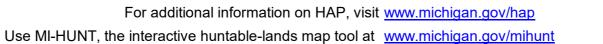


		Hill Rd., Ossineke, MI.		All				47CC	
<u>Peasley, Alan</u>	Wilson W, 8	0.4 miles west of 8544 Zbytowski Rd. (north side), Alpena, MI.	(Same as Farm Location)	Deer Only	Self-Service Box	5	137	34FW, 103CC	
<u>Sumerix, Larry</u>	Green E, 28	1533 S. Manning Hill Rd., Lachine, MI.	(Same as Farm Location)	All	Self-Service Box	2	101	5FA 96CC	
<u>Sumerix, Larry</u>	Green E, 29	1533 S. Manning Hill Rd., Lachine, MI.	(Same as Farm Location)	All	Self-Service Box	8	191	2FA 62FW 127CC	Note: HQ box moved to new location 4/19/2021
Sumerix, Larry	Green E, 30, 25	On M-65 S. (west side), 0.6 miles south of M-32, Lachine, MI.	(Same as Farm Location)	All	Self-Service Box	11	244	54FA 25FW 165CC	
Sumerix, Larry	Green E, 24	On Green Rd. (north side), 0.6 miles north of M-32, Lachine, MI.	(Same as Farm Location)	All	Self-Service Box	3	72	6FW 66CC	
Sumerix, Larry	Green E, 25	On Calcut Rd. (east side), 0.4 miles south of M-32, Lachine, MI.	(Same as Farm Location)	All	Self-Service Box	5	99	52FA 24FW 23CC	
Sumerix, Kendall	Wellington, 32	On Long Rapids Rd. (south side), 0.6 miles west of M-65., Lachine, MI.	(Same as Farm Location)	All	Self-Service Box	2	46	42CC, 4WW	
Sumerix, Kendall	Wellington, 36	On Long Rapids Rd. (south side), 0.3 miles west of Salina Rd., Lachine, MI.	(Same as Farm Location)	All	Self-Service Box	4	134	2WW, 5FW, 3FA, 124CC	



Revised: September 27, 2021





Open for Public Hunting

Hunting Access Program

Hunt types and seasons may vary. Details available at the Farm Headquarters. **www.michigan.gov/hap**

* Click on Landowner Name for Detailed Property Map

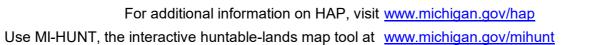
Navigating to specific HAP properties: Lands without a house or building include an approximated address to help hunters navigate close to the headquarters.

Habitat Type in Acres: WW = Wetland; FW = Forest; FA = Grassland or Brush; CC = Crop or Hay or Pasture

Landowner Name									
Click/double-click on landowner's name to activate property map	Township, Section	Property Location (Note: " ~ " means approximated address)	Headquarters (Check-in station location, if not at same location)	Hunt Types	Service Type	Hunters Allowed	Total Acres	Habitat Type	Special Notes
Sumerix, Kendall	Wellington, 36	On Long Rapids Rd. (north side), 0.1 miles west of Collins Rd. (before curve), Lachine, MI.	(Same as Farm Location)	All	Self-Service Box	2	55	55CC	
<u>Werth, Larry</u>	Wilson W, 29	On Marwede Rd. (south side), 0.2 miles west of King Settlement Rd., Alpena, MI.	Registration box serves 3 parcels total	Youth & Apprentice Only	Self-Service Box	2	68	4FA 64CC	
<u>Werth, Larry</u>	Wilson W, 8	At 90 degree curve (SE corner) of Zbytowski Rd, 0.5 miles north of Nappers Rd., Alpena, MI	(Same as Farm Location)	Youth & Apprentice Only	Self-Service Box	4	77	1FA, 52CC, 24FW	
Werth, Larry	Wilson, 20	King Settlement Rd., south of Kowalski Rd	(Same as Farm Location)	Youth & Apprentice Only	Self-Service Box	2	32	6FA, 21CC, 5FW	
Werth, Larry	Wilson E. 21	Werth Rd., 0.3 miles east of King Settlement Rd.	(Same as Farm Location)	Youth & Apprentice Only	Self-Service Box	3	116	116CC	
Werth, Ray	Wilson East, 10	On Dann Rd. (west side), 0.5 miles south of Smith Rd. and Dann Rd. 90 degree right turn, Alpena, MI.	(Same as Farm Location)	Youth and Apprentice Only	Self-Service Box	6	108	14WW, 23FA, 71FW	
Werth, Ray	Wilson West, 8, 17	On Nappers Rd. (north side), 800 feet east of Wolf Creek Rd. Alpena, MI.	(Same as Farm Location)	Youth and Apprentice Only	Self-Service Box	4	74	3FA, 28FW, 43CC	
Worth, Ron	Wilson W, 29	On Marwede Rd., 0.3 miles east of Wolf Creek Rd. (south side), Alpena, Ml.	(Same as Farm Location)	Deer Only	Self-Service Box	2	100	6FW 94CC	
<u>Zarske, Duane</u>	Wilson W, 7	On Bussie Rd. (south side), 0.3 miles east of Herron Rd., Alpena, MI.	(Same as Farm Location)	Deer Only	Self-Service Box	2	29	7FW 22CC	Hunters may use existing blind
<u>Zarske, Duane</u>	Wilson W, 7	On Zbytowski Rd. (west side), 0.4 miles north of Nappers Rd., Alpena, MI.	(Same as Farm Location)	Deer Only	Self-Service Box	2	84	3FW 81CC	Hunters may use existing blind
<u>Zbytowski, Kevin</u>	Wilson West, 18	On Nappers Rd. (south side), 1/4 mile west of Zbytowski Rd., Herron, MI.	(Same as Farm Location)	All	Self-Service Box	4	148	4FW, 148CC	
Arenac County			(click to see detailed county map of A	renac County Hu	untable Lands)				
<u>Boyle, David</u>	Augres, 12; and Sims, 7	845 North Mackinaw Road, AuGres, MI.	(Same as Farm Location)	All	Self-Service Box	6	85	57FW, 28FA	Property access requires shallov river crossing
Dittenber, Dale	Whitney, 29	Near ~ 590 North Tonkey Rd., Au Gres, MI (East side of road, no house)	(Same as Farm Location)	All	Self-Service Box	5	115	107 FA, 8 FW	
<u>MBM Farms</u>	Sims, 7	On S. Mackinaw Rd. about 0.5 mi. south of McLean Rd. (near 801 S. Mackinaw Rd.), Au Gres, MI	(Same as Farm Location)	All	Self-Service Box	2	40	24FA, 11FW	
<u>MBM Farms</u>	Turner, 8 and 17	Near 380 Main St., on the NW corner of Main St. and White Rd. Turner, MI	(Same as Farm Location)	All	Self-Service Box	3	69	36FA, 33CC	
<u>Laplant, Ed</u>	Whitney, 14	~0.2 Miles West of Glancy Rd., Tawas City, MI on the South side of Turner Rd.	(Same as Farm Location)	Spring Turkey Only	Self-Service Box	4	84	83 FA, 1 FW	



Revised: September 27, 2021





Open for Public Hunting

Hunting Access Program

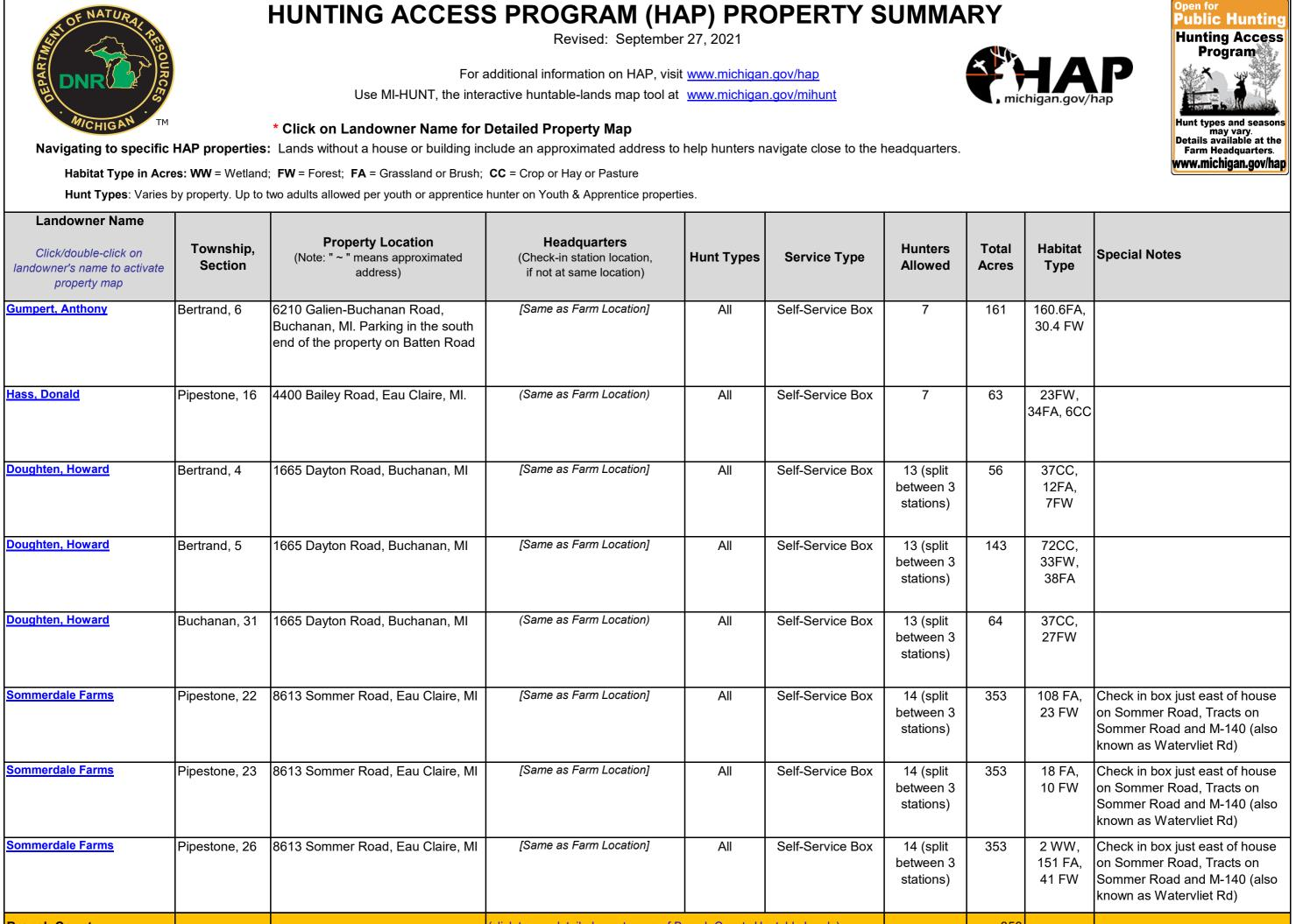
Hunt types and seasons may vary. Details available at the Farm Headquarters. **www.michigan.gov/hap**

* Click on Landowner Name for Detailed Property Map

Navigating to specific HAP properties: Lands without a house or building include an approximated address to help hunters navigate close to the headquarters.

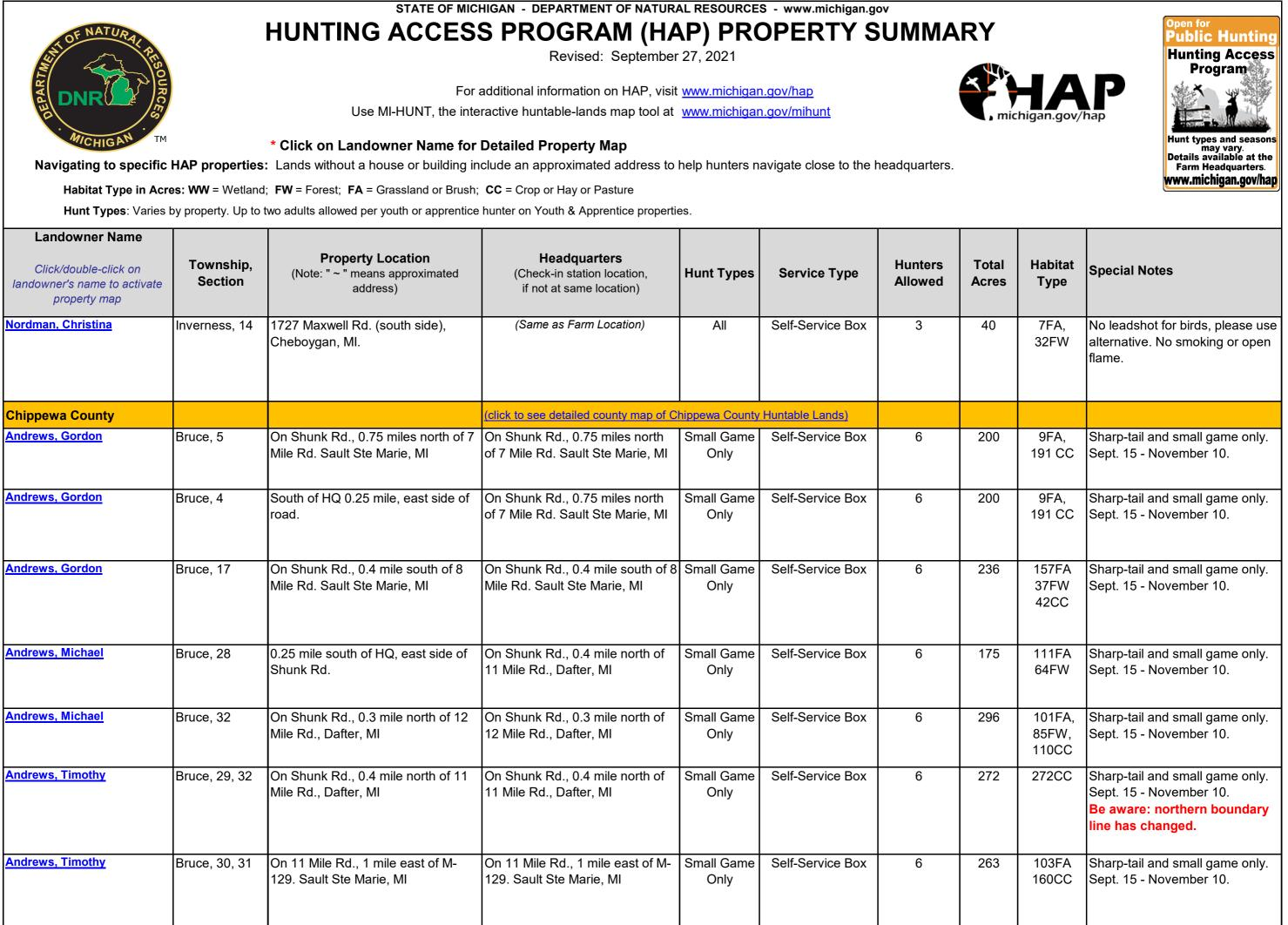
Habitat Type in Acres: WW = Wetland; FW = Forest; FA = Grassland or Brush; CC = Crop or Hay or Pasture

Landowner Name									
Click/double-click on landowner's name to activate property map	Township, Section	Property Location (Note: " ~ " means approximated address)	Headquarters (Check-in station location, if not at same location)	Hunt Types	Service Type	Hunters Allowed	Total Acres	Habitat Type	Special Notes
Nixon, Richard	Turner, 35	near ~ 2243 West Bessinger Road, AuGres, MI; North side of Bessinger Road, 1/3 mile west of Santiago Road.	(Same as Farm Location)	All	Self-Service Box	3	39	39FA	
<u>Nixon, Richard</u>	AuGres, 3	1860 Bessinger Road, AuGres, MI.	(Same as Farm Location)	All	Self-Service Box	9	92	4WW, 7FW, 81FA	
<u>Shannon, John</u>	Lincoln, 3	4265 Townline Road, Standish, MI.	(Same as Farm Location)	Youth and Apprentice Only	Self-Service Box	3	36	5FW, 31FA	
<u>Ventimiglia, Patricia</u>	Sims, 7	845 North Mackinaw Road, AuGres, MI.	(Same as Farm Location)	All	Self-Service Box	6	66	66FA	Another check-in station for another HAP landowner is to south on same side of road.
<u>Wilson, Mike</u>	Arenac, 20	near ~1502 Hagley Rd, Omer, MI (no house); or off the west side of Hagley Road (south of a short unnamed road heading west from Hagley), less than 1/2 mile north of Sterling Road, Omer, MI.	(Same as Farm Location)	All	Self-Service Box	3	35	35FA	
Bay County			(click to see detailed county map of B	ay County Hunta	able Lands)				
<u>Kyrzyzaniak, Chester</u>	Mt Forest, 1; and Pinconning 6	in front of barn at 5951 North 8-Mile Road, Mt Forest, MI; or off the west side of 8 Mile Road, 1 mile north of Whitefeather Road, Pinconning, MI; property on both sides of road.	(Same as Farm Location)	All	Self-Service Box	8	86	28FA 58CC	Station is near the end of driveway on west side of road.
<u>Rivard, Art</u>	Gibson, 26 and 35	944 Saganing Road, Bentley, MI; or north (and south) side of Saganing Road, about 1/8 mile east of Garfield Road, Bently, MI.	944 Saganing Road, Bentley, MI.	Youth and Apprentice Only	Mandatory Check- in	6 (shared between multiple properties)	64	1WW, 6FW, 30FA, 27CC	Parking along road
<u>Rivard, Art</u>	Gibson, 21	1947 Bentley Road, Bentley, MI	944 Saganing Road, Bentley, MI.	Youth and Apprentice Only	Mandatory Check- in	6 (shared between multiple properties)	40	1WW, 20FW, 17FA	Parking along road
<u>Rivard, Marie</u>	Gibson, 20 and 21	across south side of road at 1947 Bentley Road, Bentley, MI; or near ~1946 Bently Road, Bentley, MI.	(Same as Farm Location)	Youth and Apprentice Only	Mandatory Check- in	3	41	15FW, 26FA	
Berrien County			(click to see detailed county map of B	errien County H	untable Lands)				
Andrew's University	Oronoko, 35	near ~11650 S. Lake Chapin Road, Berrien Springs, MI (no house)	(Same as Farm Location)	All	Self-Service Box	12 (48 between 4 stations)	997	997FW	81 acres previously enrolled in SW corner of property was sold and removed March 25, 2021
Andrew's University	Oronoko, 36	near ~11798 Rocky Road, Berrien Springs, MI (no house)	(Same as Farm Location)	All	Self-Service Box	12 (48 between 4 stations)	997	997FW	81 acres previously enrolled in SW corner of property was sold and removed March 25, 2021
Andrew's University	Buchanan, 1	near ~4390 Herman Road, Berrien Springs, MI (no house)	(Same as Farm Location)	All	Self-Service Box	12 (48 between 4 stations)	997	997FW	81 acres previously enrolled in SW corner of property was sold and removed March 25, 2021
Andrew's University	Buchanan, 2	near ~ 12285 S. Lake Chapin Road, Berrien Springs, MI (no house)	(Same as Farm Location)	All	Self-Service Box	12 (48 between 4 stations)	997	997FW	81 acres previously enrolled in SW corner of property was sold and removed March 25, 2021



STATE OF MICHIGAN - DEPARTMENT OF NATURAL RESOURCES - www.michigan.gov

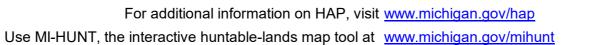
Branch County			(click to see detailed county map of B	Branch County H	untable Lands)		353		
<u>Grove, John</u>	Algansee, 31	644 South Fremont, Reading, MI.	(Same as Farm Location)	All	Self-Service Box	4	177	6WW, 11FW, 160CC	DO NOT Approach House at headquarters. Park on lane between cropfield and brush.
<u>Smoker, Ralph</u>	Bethel, 7	678 West Central Road, Bronson, Ml.	(Same as Farm Location)	All	Self-Service Box	5	61	20FW, 41FA	Sign-in box located on back porch. Park at SE corner of property (see star on map)
Calhoun County			(click to see detailed county map of C	Calhoun County I	Huntable Lands)				
<u>Landis, Lance</u>	Clarendon, 35	762 23 Mile Road, Homer, MI.	(Same as Farm Location)	All	Self-Service Box	2	42	1WW, 13FA, 28CC	
Cheboygan County			(click to see detailed county map of C	Cheboygan Cour	ty Huntable Lands)				
<u>Borowicz, Ernest</u>	Mullett, 19	~1 mile north of E. Numbers Road and South Extension Road intersection (East side), Cheboygan, MI	(Same as Farm Location)	All	Self-Service Box	4	46	46FW	
<u>Bur, Joe</u>	Inverness, 17	Take N. Extension Rd north of Riggsville Rd about 2 miles to T in road. Turn right onto Wallace Rd (no sign), approximately one mile to property. Cheboygan, MI"	(Same as Farm Location)	All	Self-Service Box	6	78	78FW	
<u>Bur, Joe</u>	Munro. 22	On West Dotski Rd., 200 feet west of Bonnett Rd. (south side), Cheboygan, MI	(Same as Farm Location)	All	Self-Service Box	3	39	15FA, 25FW	



Andrews, Timothy	Bruce, 33	East side of Shunk Rd., across from HQ	On Shunk Rd., 0.3 mile north of 12 Mile Rd., Dafter, MI	Small Game Only	Self-Service Box	6	248	9FA 202CC 37FW	Sharp-tail and small game only. Sept. 15 - November 10.
Burton, Grace	Soo, 4, 33	5890 S. Ridge Road, Sault Ste Marie, Ml	On S. Ridge Road 0.4 miles south of 6 Mile Road (west side), Sault Ste Marie, MI	Small Game Only	Self-Service Box	6	105	14WW, 8 FA, 13FW, 20CC	Sharp-tail and small game only. Sept. 15 - November 10.
<u>Hudson, John</u>	Superior, 27, 28	0.1 mile north of 10870 S. Bound Rd. (west side), Dafter, MI.	(Same as Farm Location)	Sharp-tailed Grouse Only	Self-Service Box	6	154	16WW, 92FA, 49FW	Sharp-tail only. October 10 - 31.
<u>Hudson, John</u>	Superior 33, 34	On S. Bound Rd., 0.5 miles north of Lockhart Rd. (west side), Dafter, MI.	(Same as Farm Location)	Sharp-tailed Grouse Only	Self-Service Box	8	385	24WW, 94FA, 73FW, 194CC	Sharp-tail only. October 10 - 31.
<u>Hudson, John</u>	Superior, 33 & Kinross, 04	On Lockhart Rd., 0.4 miles west of S. Bound Rd. (north side), Dafter, MI.	(Same as Farm Location)	Sharp-tailed Grouse Only	Self-Service Box	8	255	93FW, 162CC	Sharp-tail only. October 10 - 31.
<u>Superior State Farms Co.</u>	Soo, 29	0.1 Mile East of 1082 E 5 Mile Road on South Side of Road	(Same as Farm Location)	Sharp-tailed Grouse Only	Self-Service Box	8	72	34 FA 49CC	Sharp-tail only. October 10 - 31.
Superior State Farms Co.	Soo, 32	0.3 Miles East of 1082 5 Mile Road on North Side of Road	(Same as Farm Location)	Sharp-tailed Grouse Only	Self-Service Box	6	83	83 FA	Sharp-tail only. October 10 - 31.
Superior State Farms Co.	Bruce, 4 and Soo 33	0.3 Miles East intersection S. Shunk Road and E6 Mile Road	(Same as Farm Location)	Sharp-tailed Grouse Only	Self-Service Box	12	120	11 WW, 7 FA, 97 CC 5 FW	Sharp-tail only. October 10 - 31.



Revised: September 27, 2021





Open for Public Hunting

Hunting Access Program

Hunt types and seasons may vary. Details available at the Farm Headquarters. **www.michigan.gov/hap**

* Click on Landowner Name for Detailed Property Map

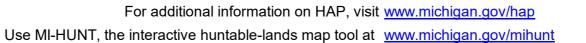
Navigating to specific HAP properties: Lands without a house or building include an approximated address to help hunters navigate close to the headquarters.

Habitat Type in Acres: WW = Wetland; FW = Forest; FA = Grassland or Brush; CC = Crop or Hay or Pasture

Landowner Name									
Click/double-click on landowner's name to activate property map	Township, Section	Property Location (Note: " ~ " means approximated address)	Headquarters (Check-in station location, if not at same location)	Hunt Types	Service Type	Hunters Allowed	Total Acres	Habitat Type	Special Notes
<u>Sweeten, Jeremy</u>	Dafter, 3, 4	12248 S. Bound Road, Rudyard MI (on East side of Road)	(Same as Farm Location)	Sharp-tailed Grouse Only	Self-Service Box	12	262	202 FA, 60 FW	Sharp-tail only. October 10 - 31.
<u>Shunk, Spencer</u>	Soo, 27	0.1 mile north of 5 Mile Rd. on Ridge Rd., on east side of road, Sault Ste Marie, MI.	(Same as Farm Location)	Sharp-tailed Grouse Only	Self-Service Box	6	154	154FA	Sharp-tail only. October 10 - 31.
Shunk, Spencer	Soo, 27, 34	At Ridge Rd. and 5 1/4 mile Rd., on east side of road, Sault Ste Marie, MI.	(Same as Farm Location)	Sharp-tailed Grouse Only	Self-Service Box	4	79	79FA	Sharp-tail only. October 10 - 31.
Shunk, Spencer	Soo, 28 & 33	0.1 miles north of 5 Mile Rd. on Ridge Road, on west side of road, Sault Ste Marie, MI.	(Same as Farm Location)	Sharp-tailed Grouse Only	Self-Service Box	6	139	139FA, 5FW	Sharp-tail only. October 10 - 31.
Shunk, Spencer	Soo, 28	0.2 miles north of 5 Mile Rd. on Shunk Rd., on east side of road, Sault Ste Marie, MI.	(Same as Farm Location)	Sharp-tailed Grouse Only	Self-Service Box	6	117	2WW, 107FA, 8FW	Sharp-tail only. October 10 - 31.
<u>Shunk, Spencer</u>	Soo, 29	4800 S. Shunk Rd., Sault Ste Marie, MI.	(Same as Farm Location)	Sharp-tailed Grouse Only	Self-Service Box	4	61	61FA	Sharp-tail only. October 10 - 31.
Shunk, Spencer	Bruce, 9	On Ridge Rd., 3/4 mile south of 7 Mile Rd., on west side of road, Sault Ste Marie, MI.	(Same as Farm Location)	Sharp-tailed Grouse Only	Self-Service Box	4	67	54FA, 13FW	Sharp-tail only. October 10 - 31.
Shunk, Spencer	Bruce, 23	4538 E. 9 Mile Rd., on south side of road, Sault Ste Marie, MI.	(Same as Farm Location)	Sharp-tailed Grouse Only	Self-Service Box	6	147	6WW, 43 FA, 98FW	Sharp-tail only. October 10 - 31.
Turner, Randall	Bruce, 3, 34		East 12 Mile Rd., approx 0.25 mile west of Riverside Dr. Dafter, MI	Small Game Only	Self-Service Box	16	490	56WW, 22FA, 282 CC 130FW	Sharp-tail and small game only. Sept. 15 - November 10.
Turner, Randall	Bruce, 20	9774 S. Skunk Rd. Dafter, MI 49274	(Same as Farm Location)	Small Game Only	Self-Service Box	8	219	6 FW 213 CC	Sharp-tail and small game only. Sept. 15 - November 10.
Van Luven, Melvin	Bruce, 14	4465 E. 9 Mile Road, Sault Ste Marie, MI	On 9 Mile Road, 0.2 miles east of Riverside Drive (north side)	Small Game Only	Self-Service Box	4	69	27 FW 42 CC	Sharp-tail and small game only. Sept. 15 - November 10.
<u>Van Luven, Melvin</u>	Bruce, 14	4465 E. 9 Mile Road, Sault Ste Marie, MI	On S. Nicolet Road, 0.8 miles north of 9 Mile Road (east side)	Small Game Only	Self-Service Box	6	106	29 FA, 27 FW, 50 CC	Sharp-tail and small game only. Sept. 15 - November 10.
Van Luven, Melvin	Bruce, 22	4465 E. 9 Mile Road, Sault Ste Marie, MI	On 9 Mile Road, 0.2 miles west of Riverside Drive (south side)	Small Game Only	Self-Service Box	4	60	7 WW, 24 FA, 29 CC	Sharp-tail and small game only. Sept. 15 - November 10.
Gratiot County			(click to see detailed county map of G	ratiot County Hu	Intable Lands)				
English, Kendall	Emerson, 27	off the north side of East Saint Charles Road, 1/3 mile west of North Crapo Road, Ithaca, MI.	(Same as Farm Location)	All	Self-Service Box	3	70	10FA, 60CC	
English, Kendall	Hamilton, 3	off the north side Filmore Road, 1/2 mile west of South Woodbridge Road, Ithaca, MI.	(Same as Farm Location)	All	Self-Service Box	3	70	8FA, 62CC	
English, Kendall	Lafayette, 3	near ~5510 North Barry Road, Lafayette (no house); or off the east side of Barry Road, 1/2mi north of E.Van Buren Road, Breckenridge, MI.	(Same as Farm Location)	All	Self-Service Box	10 (shared between multiple properties)	178	31FA, 147CC	Permits are shared between 4 properties totaling 373 acres.



Revised: September 27, 2021





Open for Public Hunting

Hunting Access Program

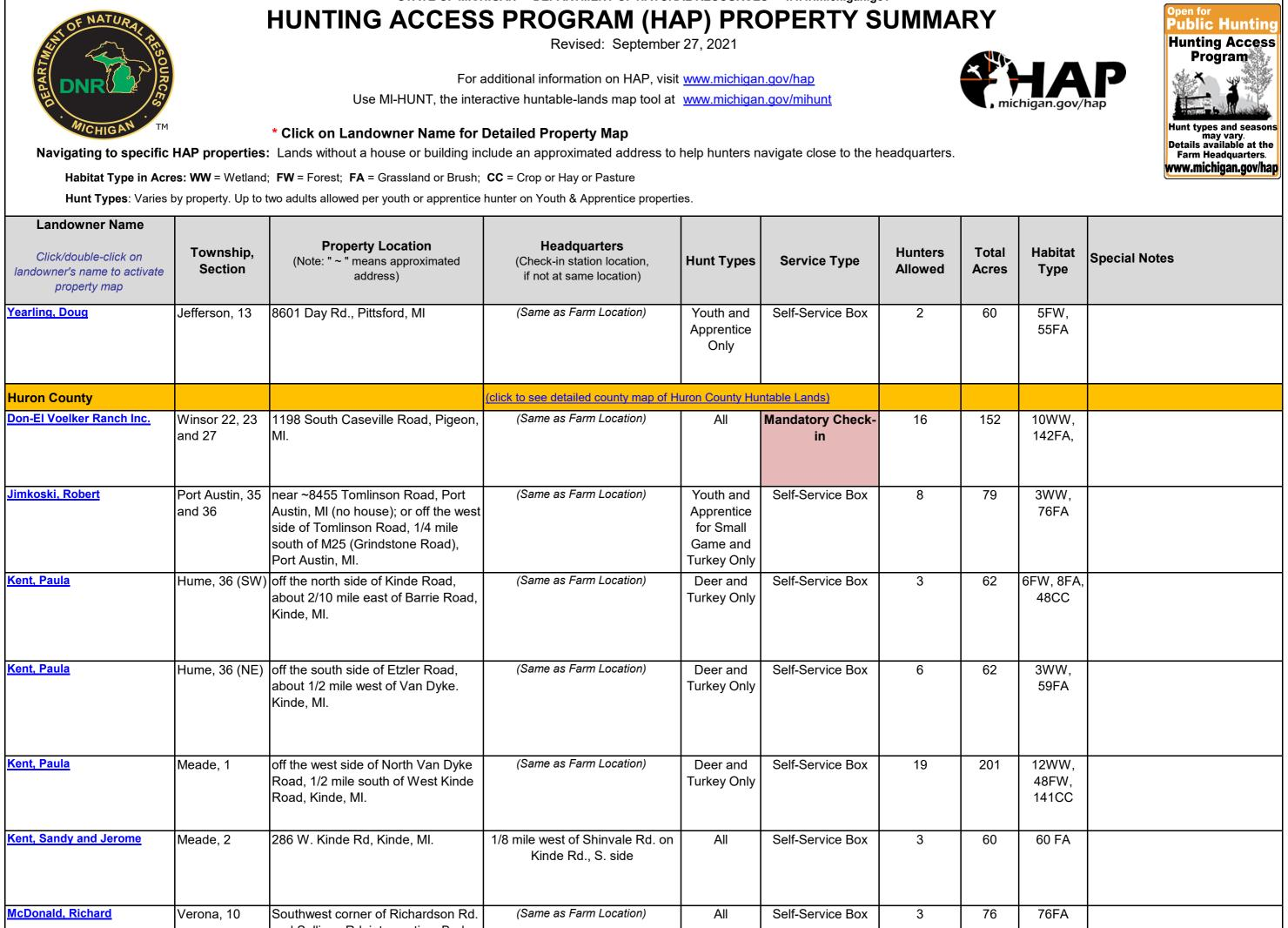
Hunt types and seasons may vary. Details available at the Farm Headquarters. **www.michigan.gov/hap**

* Click on Landowner Name for Detailed Property Map

Navigating to specific HAP properties: Lands without a house or building include an approximated address to help hunters navigate close to the headquarters.

Habitat Type in Acres: WW = Wetland; FW = Forest; FA = Grassland or Brush; CC = Crop or Hay or Pasture

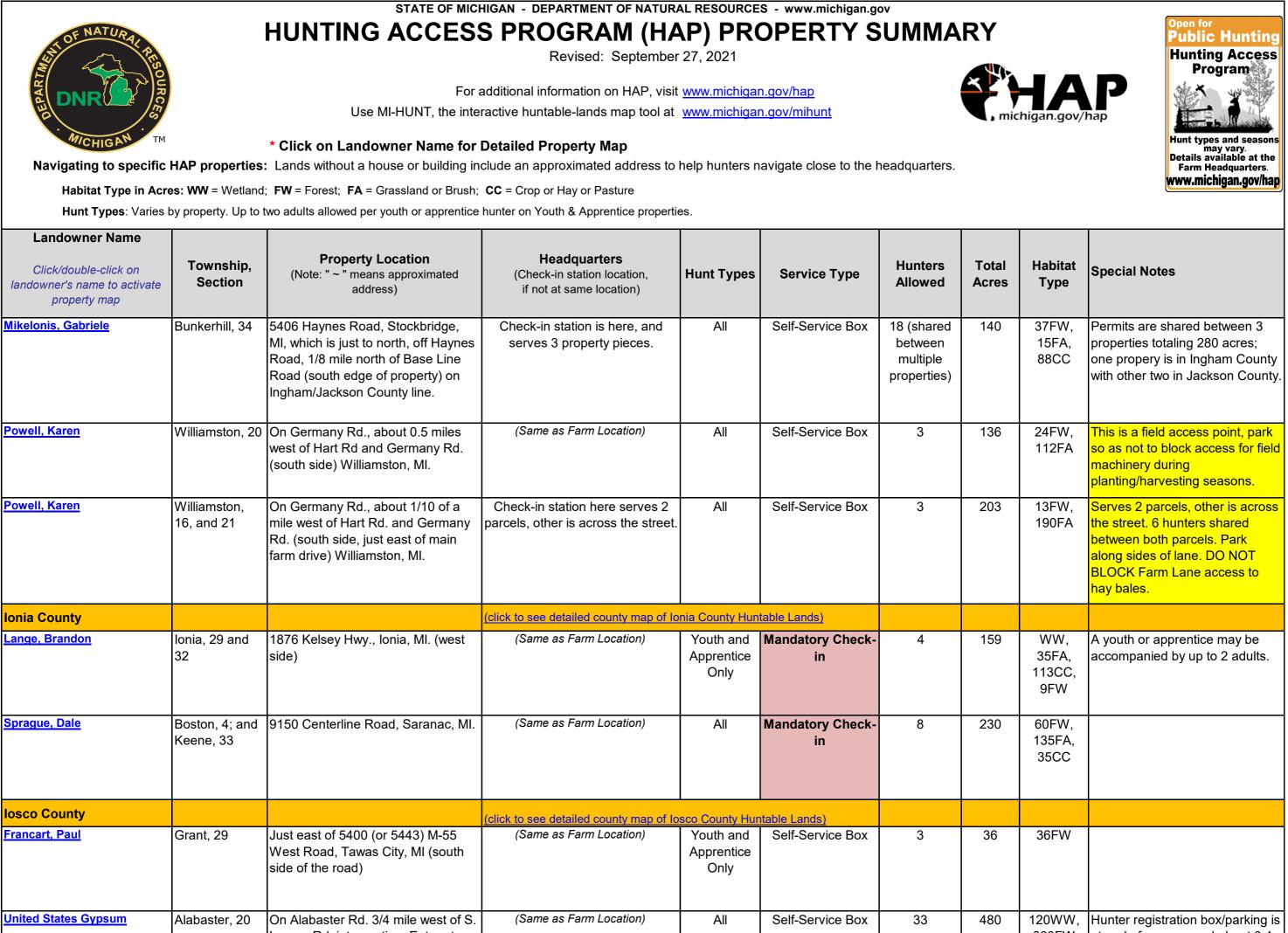
31.00	<u> </u>						-		
Landowner Name Click/double-click on landowner's name to activate property map	Township, Section	Property Location (Note: " ~ " means approximated address)	Headquarters (Check-in station location, if not at same location)	Hunt Types	Service Type	Hunters Allowed	Total Acres	Habitat Type	Special Notes
<u>English, Kendall</u>	Lafayette, 4	near ~8783 East Van Buren Road, Lafayette (no house).	near ~5510 North Barry Road, Lafayette (no house); or off the east side of Barry Road, 1/2mi north of E.Van Buren Road, Breckenridge, MI.	All	Self-Service Box	10 (shared between multiple properties)	71	13FA, 58CC	Permits are shared between 4 properties totaling 373 acres.
English, Kendall	Lafayette, 7	near ~4269 North McClelland Road, Lafayette (no house).	near ~5510 North Barry Road, Lafayette (no house); or off the east side of Barry Road, 1/2mi north of E.Van Buren Road, Breckenridge, MI.	All	Self-Service Box	10 (shared between multiple properties)	49	9FA, 40CC	Permits are shared between 4 properties totaling 373 acres.
<u>English, Kendall</u>	Lafayette, 8	near ~7240 East Van Buren Road, Lafayette (no house).	near ~5510 North Barry Road, Lafayette (no house); or off the east side of Barry Road, 1/2mi north of E.Van Buren Road, Breckenridge, MI.	All	Self-Service Box	10 (shared between multiple properties)	75	13FA, 62CC	Permits are shared between 4 properties totaling 373 acres.
English, Kendall	Lafayette, 20	near ~2827 North Ransom Road, Lafayette, MI (no house); or off the west side Ransom Road, 1/4 mile south of Tyler Road, Breckenridge, MI.	(Same as Farm Location)	All	Self-Service Box	10 (shared between multiple properties)	94		Permits are shared between 4 properties totaling 378 acres.
<u>English, Kendall</u>	Lafayette, 16 and 21	Property on both sides of road; south parking near ~8598 East Tyler Road, Lafayette, MI (no house); north parking near ~8749 East Tyler Road, Lafayette, MI (no house).	near ~2827 North Ransom Road, Lafayette, MI (no house); or off the west side Ransom Road, 1/4 mile south of Tyler Road, Breckenridge, MI.	All	Self-Service Box	10 (shared between multiple properties)	156		Permits are shared between 4 properties totaling 378 acres.
English, Kendall	Lafayette, 22	near ~8598 East Tyler Road, Lafayette (no house); or off the east side of North Barry Road, 1/4 mile south of Tyler Road, Breckenridge, MI.	near ~2827 North Ransom Road, Lafayette, MI (no house); or off the west side Ransom Road, 1/4 mile south of Tyler Road, Breckenridge, MI.	All	Self-Service Box	10 (shared between multiple properties)	102	4FA, 104CC	Permits are shared between 4 properties totaling 378 acres.
Hillsdale County			(click to see detailed county map of H	lillsdale County I	Huntable Lands)				
Birdsall, Paul	Woodbridge, 1	near ~2290 Squawfield Road, Hillsdale, MI (no house), on the south side of road	(Same as Farm Location)	All	Self-Service Box	2	60	60 FA	
Birdsall, Paul	Woodbridge, 1, 2	near ~1725 Rodgers Road, Hillsdale, MI (no house), on the north side of the road	(Same as Farm Location)	All	Self-Service Box	2	49	48 FA, 1 FW	
<u>Goering, Gene</u>	Pittsford, 22	off the northwest corner of Union Road and Sage Road, Waldron, MI.	(Same as Farm Location)	Youth and Apprentice Only	Self-Service Box	4	78	1WW, 3FW, 70FA, 4CC	
<u>Goering, Gene</u>	Pittsford, 34	off the south side of Waldron Road, 1/2 south of Yost Road, Hudson, MI.	(Same as Farm Location)	All	Self-Service Box	2	40	1WW, 7FW, 32FA	
<u>Havens, Charles</u>	Jefferson, 12	Across the road from 8538 Day Rd. on th north side of the road, Pittsford, MI	(Same as Farm Location)	Youth and Apprentice Only	Self-Service Box	3	57	57FA	Not to be confused with a different HAP property sign-in box directly across on south side of the road.
<u>Schmeltz, Dale</u>	Jefferson, 19 and 30	3771 Reading Road, Osseo, MI.	(Same as Farm Location)	All	Self-Service Box	2	107	1WW, 21FW, 2FA, 83CC	
<u>Williams, Darrel</u>	Adams, 35	1591 S, Tripp Road, Osseo, MI.	(Same as Farm Location)	All	Self-Service Box	4	77	27FW, 40FA, 10CC	



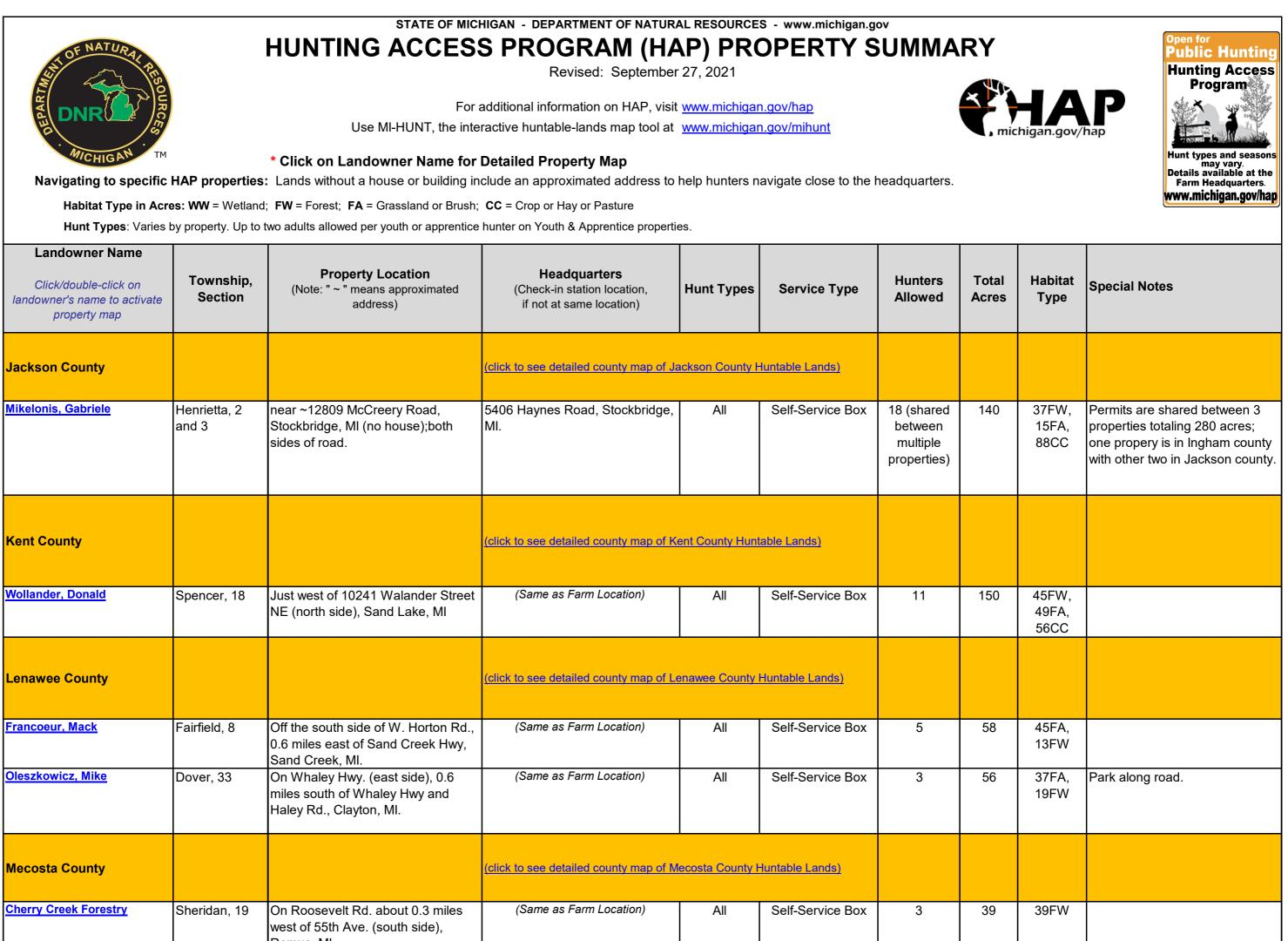


STATE OF MICHIGAN - DEPARTMENT OF NATURAL RESOURCES - www.michigan.gov

<u>McDonald, Richard</u>	Verona, 10	Southwest corner of Richardson Rd. and Sullivan Rd. intersection, Bad Axe, MI.	(Same as Farm Location)	All	Self-Service Box	3	76	76FA	
McDonald, Richard	Lincoln, 28	Intersection of Minnick Rd. and Carpenter Rd. (northwest corner), Bad Axe, MI.	(Same as Farm Location)	All	Self-Service Box	1	36	36FA	
<u>Mausolf, Joseph</u>	Hume, 32	near ~2916 West Kinde Road, Hume, MI (no house); or off the north side of Kinde Road, about 1/4 mile east of Pinnebog Road, Kinde, MI.	(Same as Farm Location)	All	Self-Service Box	5	48	48FA	
<u>Petit, Irene</u>	Hume, 33 and 34	off the east side of North McMillan Road, 1/4 mile south of Kinde Road, Port Austin, MI.	(Same as Farm Location)	All	Self-Service Box	10	182	13FA, 169CC	No driving on land
<u>Petit, Irene</u>	Meade 3 and 4	off the east side of North McMillan Road, 1/2 mile north of Kinde Road, Port Austin, MI.	(Same as Farm Location)	All	Self-Service Box	12	182	35FW, 21FA, 136CC	No driving on land
<u>Petit, Patricia</u>	Port Austin, 28	1/2 mile east of Hellems Road on Pointe Aux Barques Road (south side), Port Austin, MI., long driveway	(Same as Farm Location)	Youth and Apprentice: Small Game and Turkey	Self-Service Box	5	87	7WW, 20FA, 60CC	No hunting in standing crops until after harvest.
Polk, Patricia	Verona, 22	280 Carpenter Road, Bad Axe, MI.	(Same as Farm Location)	Youth and Apprentice Only	Self-Service Box	3	38	3WW, 12FA, 23CC	In north half: one hunter only, no standing in crops; in south (gass/wooded area): two hunters.
Ingham County			(click to see detailed county map of	Ingham County H	luntable Lands)				



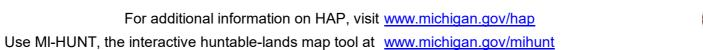
		Lorenz Rd. intersection. Enter at access road (south side), Tawas City, MI.						360FW	at end of access road about 0.4 miles.
United States Gypsum	Alabaster, 17	On S. Lorenz Rd. (west side), about 1/4 mile north of Alabaster Rd., Tawas City, MI.	(Same as Farm Location)	All	Self-Service Box	13	160	25WW, 135FW	
United States Gypsum	Alabaster, 16	On S. Lorenz Rd. (east side), about 1/4 mile north of Alabaster Rd., Tawas City, MI.	(Same as Farm Location)	All	Self-Service Box	13	160	15WW, 145FW	
Isabella County			(click to see detailed county map of Is	abella County H	luntable Lands)				
<u>Brookens, Roger</u>	Lincoln, 18, 19	9200 S. Green, Shepherd, MI.	(Same as Farm Location)	Small Game and Turkey Only	Self-Service Box	2	238	1WW, 23FW, 9FA, 205CC	
<u>Sisco, Allen</u>	Coldwater, 34	off the west sideof North Rolland Road, about 1/4 mile south of Battle Road, Lake, MI.	(Same as Farm Location)	Small Game and Turkey Only	Self-Service Box	4	48	21FW, 27FA	
<u>Sisco, Raymond</u>	Coldwater, 33	Barn located on Battle Rd, 1/8 mile west of Rolland Rd.	Mail Box and Parking located at driveway adjacent to barn	Small Game and Turkey Only	Self-Service Box	3	65	35FW, 30FA	
<u>Sisco, Allen</u>	Coldwater, 27 and 28	7132 Rolland Road, Lake, MI.	(Same as Farm Location)	Small Game and Turkey Only	Self-Service Box	4	64	31FW, 33FA	



		Remus, MI.							
Midland County			(click to see detailed county map of Midland County Huntable Lands)						
Andreasen, Alfred	Lee, 31	Near ~2700 W. Gordonville Road, Midland, MI (no house), on south side of the street.	(Same as Farm Location)	All	Self-Service Box	12	220	220FW	No driving on trails, park on the street.
<u>Timmer, Joan</u>	Warren, 35	3625 W. Fike Rd., Coleman, MI	(Same as Farm Location)	All	Mandatory Check- in: See Notes	3	35	32FA, 3FW	Call 989-465-1937. Leave message with name, date, time. Must also complete registration folder located in HAP box.
Montcalm County			(click to see detailed county map of M	lontcalm County	<u>r Huntable Lands)</u>				
<u>Wyckoff, William</u>	Fairplains, 29 and 33	4322 West Fenwick Road, Greenville, MI.	(Same as Farm Location)	All	Self-Service Box	8 (shared between multiple properties)	100	5WW, 89FW, 6FA	
<u>Wyckoff, William</u>	(Fairplains, 33)	(this is second map, because of mult	iple property pieces which do not fi	t on one map)					
Montmorency County			<u>(click to see detailed county map of Montmorency County Huntable Lands)</u>						
<u>Matelski Lumber</u>	South Part Vienna, 11	Less than 1/2 mile west of Secrist Road and Old State Road, Atlanta, MI	(Same as Farm Location)	All	Self-Service Box	16	160	160 FW	



Revised: September 27, 2021





Open for Public Hunting

Hunting Access Program

Hunt types and seasons may vary. Details available at the Farm Headquarters. **www.michigan.gov/hap**

* Click on Landowner Name for Detailed Property Map

Navigating to specific HAP properties: Lands without a house or building include an approximated address to help hunters navigate close to the headquarters.

Habitat Type in Acres: WW = Wetland; FW = Forest; FA = Grassland or Brush; CC = Crop or Hay or Pasture

Landowner Name Click/double-click on landowner's name to activate property map	Township, Section	Property Location (Note: " ~ " means approximated address)	Headquarters (Check-in station location, if not at same location)	Hunt Types	Service Type	Hunters Allowed	Total Acres	Habitat Type	Special Notes
<u>Matelski Lumber</u>	South Part Vienna, 14	~1 mile northwest of M-32 on Camp 8 Road, Atlanta, MI	(Same as Farm Location)	All	Self-Service Box	24	275	15FA, 260 FW	
<u>Schalk, Galen</u>	E. Part Montmorency, 35	On Morrow Rd. about 1/3 mile north of Anchor Lake Rd. (east side), Hillman, MI.	(Same as Farm Location)	All	Self-Service Box	3	64	5WW, 59FA	
<u>Smith, Pete</u>	Avery, 5,6,7,8	13799 M-32 Hwy (south side), Atlanta, MI.	(Same as Farm Location)	All	Self-Service Box	10	663	249FA, 229FW, 185CC	Box and parking is down dirt driveway to hoop barn, do not block driveway.
Newaygo County			(click to see detailed county map of I	Newaygo County	<u>Huntable Lands)</u>				
<u>Howes, Joseph</u>	Lincoln, 27	2019 West One Mile Rd., White Cloud, Ml.	(Same as Farm Location)	Youth & Apprentice Only	Self-Service Box	6	100	100FW	
Oscoda County			(click to see detailed county map of (Oscoda County F	luntable Lands)				
<u>Layman, Bill</u>	Comins West, 15	~1/2 mile north of M-33/M-72 intersection, between 1646 and 1793 Knepp Road on Layman Lane, Fairview, MI	(Same as Farm Location)	All	Self-Service Box	4	40	40FW	Parking and sign-in box along Knepp Road. Walk in to property along easement trail.
Presque Isle County			(click to see detailed county map of I	Presque Isle Cou	nty Huntable Lands)				
<u>Laatsch, Vanessa</u>	Allis (N), 35, 36	Dead end of Hackett Lake Hwy., west of Little Rainey Rd., Onway, MI.	(Same as Farm Location)	All	Self-Service Box	10	367	25FA, 342FW	Be mindful of snow plows when parking.
Johnson, Nicholas & Abby	Moltke, 16	Just north of 2330 N. Angle Rd. (south side of road), Rogers City, MI	(Same as Farm Location)	Youth and Apprentice Only	Self-Service Box	5	100	38FW, 32FA, 30CC	
<u>Krupa, John</u>	Bearinger North, 35	On Grace Harbor Rd., 0.8 miles west of US Hwy 23 and Grace Harbor Rd. intersection. (southeast corner), Millersburg, MI.	(Same as Farm Location)	All	Self-Service Box	7	78	78FW	Park near gate. Registration box located southeast of gate.
<u>Schalk, Wayne</u>	Belknap, 34	On West Hawks Hwy (north side), 3/4 mile west of S. Rogers Rd. Hawks, MI.	(Same as Farm Location)	All	Self-Service Box	8	80	80FW	
Saginaw County			(click to see detailed county map of s	Saginaw County I	Huntable Lands)				
Horger, Marty	Chesaning, 18	off the south side of Highway M57 (or West Brady Road), about 2/5 mile east of M52. Chesaning, MI.	(Same as Farm Location)	All	Self-Service Box	5	59	13FW, 46FA	
<u>Schmiege, Art</u>	Brady W, 2	approx. 1/8 mi. west of Fordney Rd and Baldwin Rd. intersection (North side past ditch), Chesaning, MI.	(Same as Farm Location)	Spring turkey Only	Self-Service Box	2	66	9FW, 57FA	Do not block entrance to field when parking.
Sanilac County			(click to see detailed county map of S	Sanilac County H	untable Lands)				
Ferguson, Mitch	Elmer, 32	2870 Juhl Road, Marlette, Ml.	(Same as Farm Location)	Youth and Apprentice	Self-Service Box	2	114	10FW, 104CC	
<u>Nicklas, Frank</u>	Washington, 12; Sanilac, 7	795 South Goetze Road, Carsonville, MI.	(Same as Farm Location)	All	Self-Service Box	6	338	2WW, 20FA, 40FW, 276CC	

